

(DEEMED TO BE UNIVERSITY)

Recognised under Sec. 3(A) Of the UGC Act 1956

Accredited by NAAC with 'A' Grade

Date: 25.11.2021

CERTIFICATE

4.1.3 Availability and adequacy of general campus facilities and overall ambience.

The data furnished by the Yenepoya (Deemed to be University) pertaining to Geo-tagged photographs of the campus facilities from page number 2 to 38 has been verified.

ATTESTED

Dr.Gangadhara Somayaji K.S. Registrar

Yenspoya(Deemed to be University)
University Road, Deralakat te
Mangalore-575 018, Karnataka




(DEEMED TO BE UNIVERSITY)
Recognized under Sec 3(A) of the UGC Act 1956
Accredited by NAAC with 'A' Grade

4.1.3

Availability and adequacy of general campus facilities and overall ambience

Link for Photographs/Geo-tagging of Campus facilities



YENEPOYA (DEEMED TO BE UNIVERSITY)

Geo-tagged photos of General Campus facilities

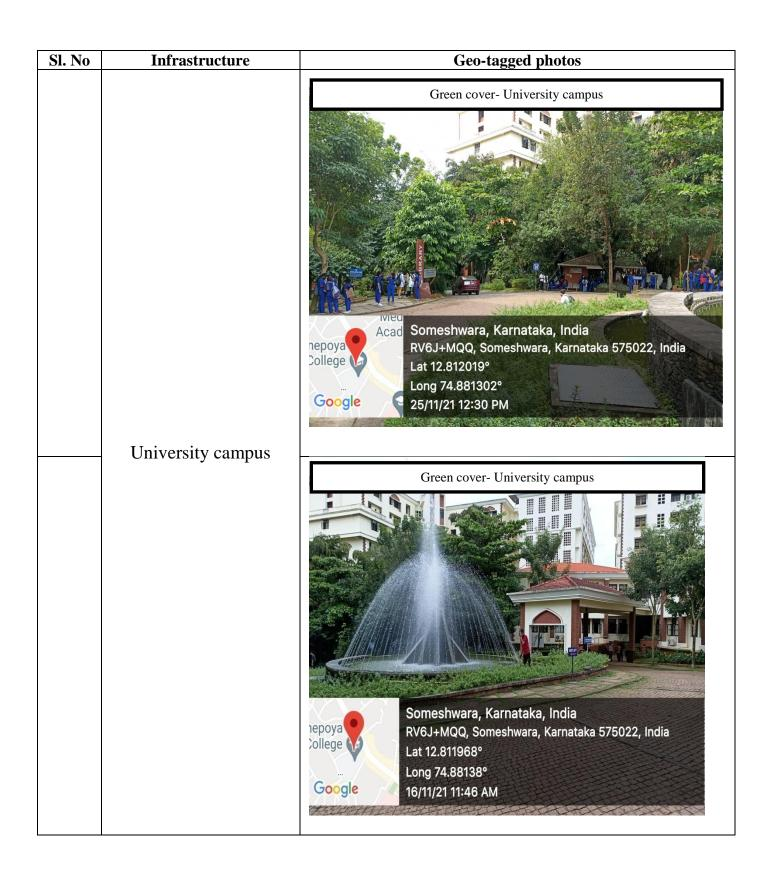
Sl. No	Infrastructure	Page No.
1.	Constituent units of the University amidst lush green surroundings	5-6
2.	 Maintenance and vigilance of the campus CCTV surveillance room, University campus CCTV, University campus Security personnel, University campus 	7-8
3.	Signage, pathways and roads Signage Pathways Roads 	9-10
4.	 Eco - friendly campus Ban on use of Plastic e - vehicles Solid waste management Vermi Composting Unit Sewage Treatment Plant 	11-16
5.	Fire safety measures • Fire exit • Fire extinguisher and water hydrant	17
6.	Hostel and staff quarters	18-27

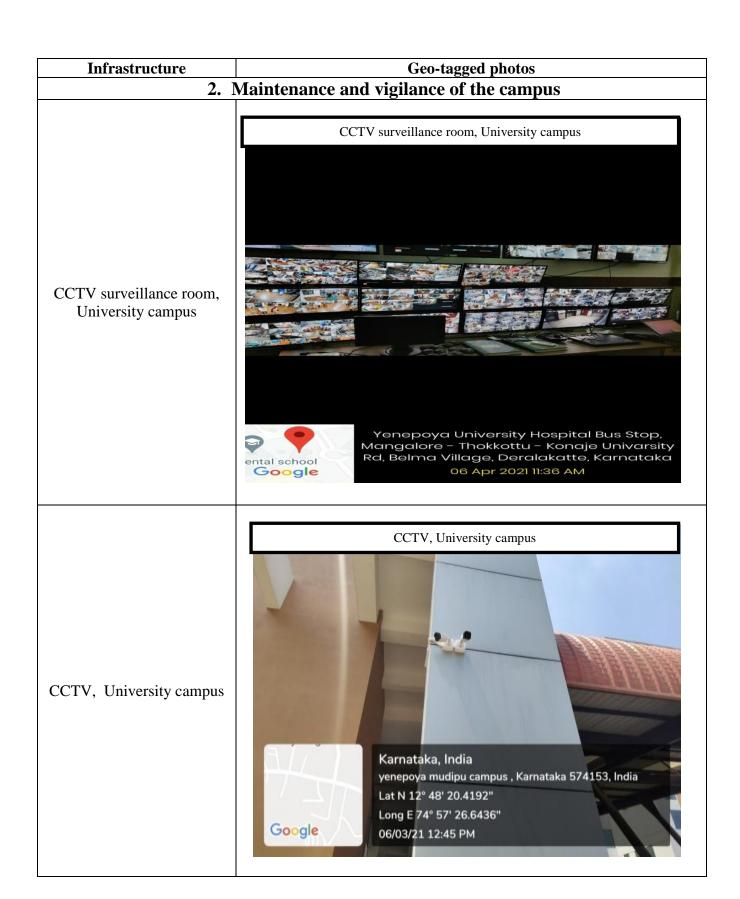
	 Tech Bay Mphasis gents and ladies hostel Zulekha bhavan, staff quarters Hassan enclave, staff quarters Campus staff quarters Silver Sand, staff quarters Flavy apartment staff quarters Home links staff quarters Vas lane guest house Meridiyen guest house 	
7.	Medical facilitiesStaff clinicYen Arogya card	28
8.	Laundry Services	29
9.	Toilets Ladies toilet Gents toilet Physically challenged toilet	29-30
10.	 Canteen / Cafeteria Canteen 1 Canteen 2 Campus coffee shop / cafeteria, Ayurveda College Central kitchen 	31-33
11.	 Solar energy tapping and water re cycling Roof top solar panel Solar Panel for electricity Solar panel for hot water – Hostel Rain Harvesting ponds Rain water harvesting to bore well Roof rain water harvesting Open well 	33-35
12.	Additional facilities	36-38



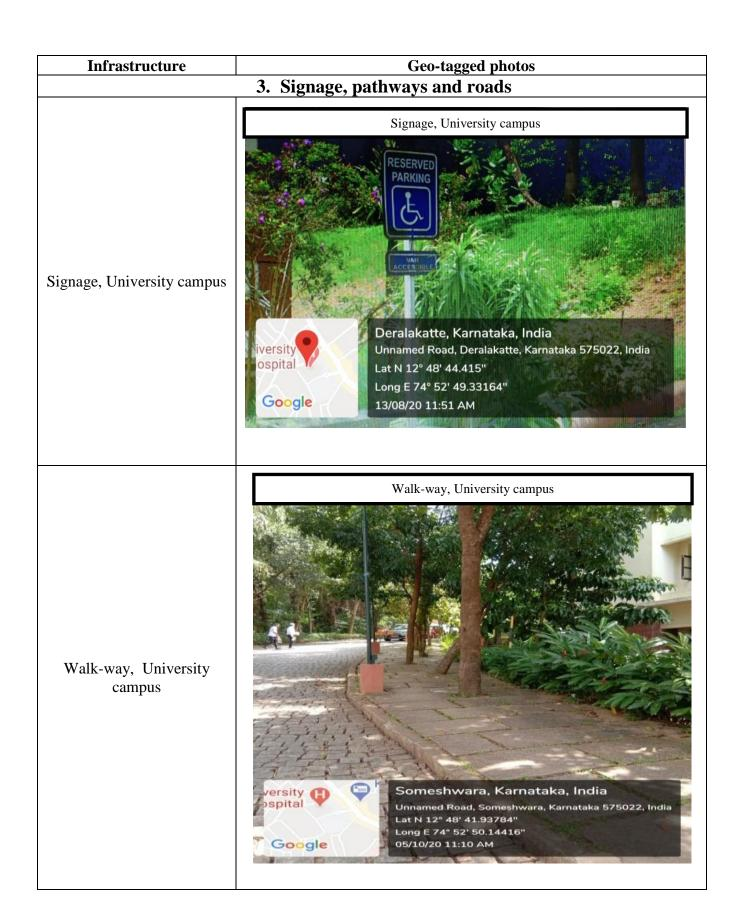
Geo-tagged photos of General Campus facilities



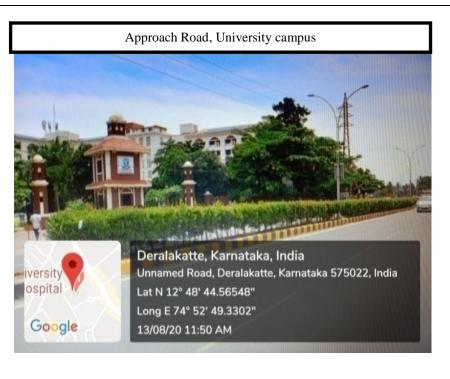


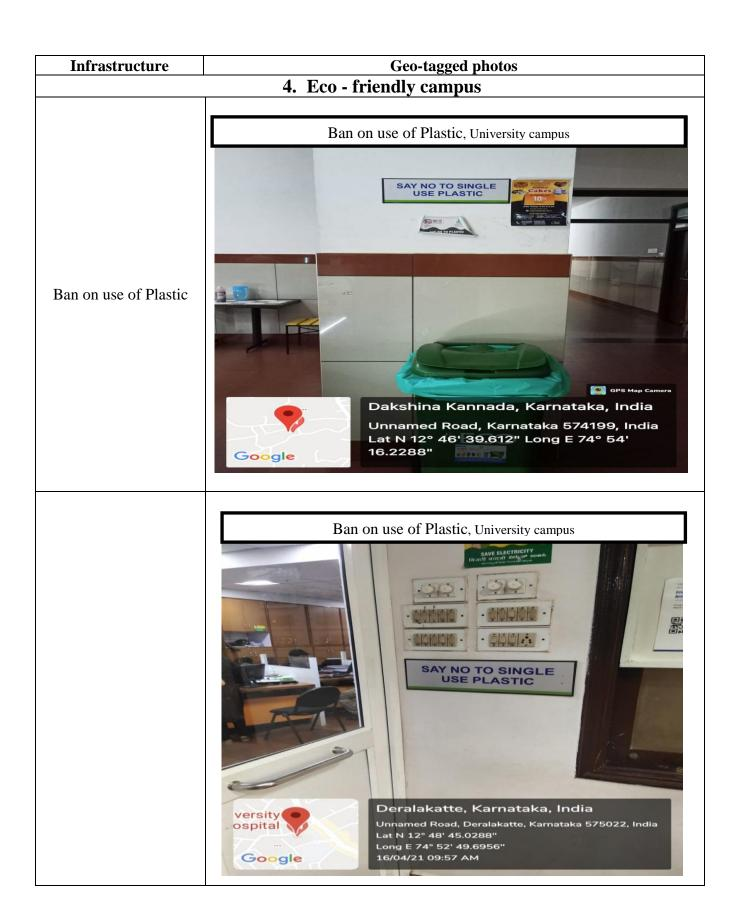


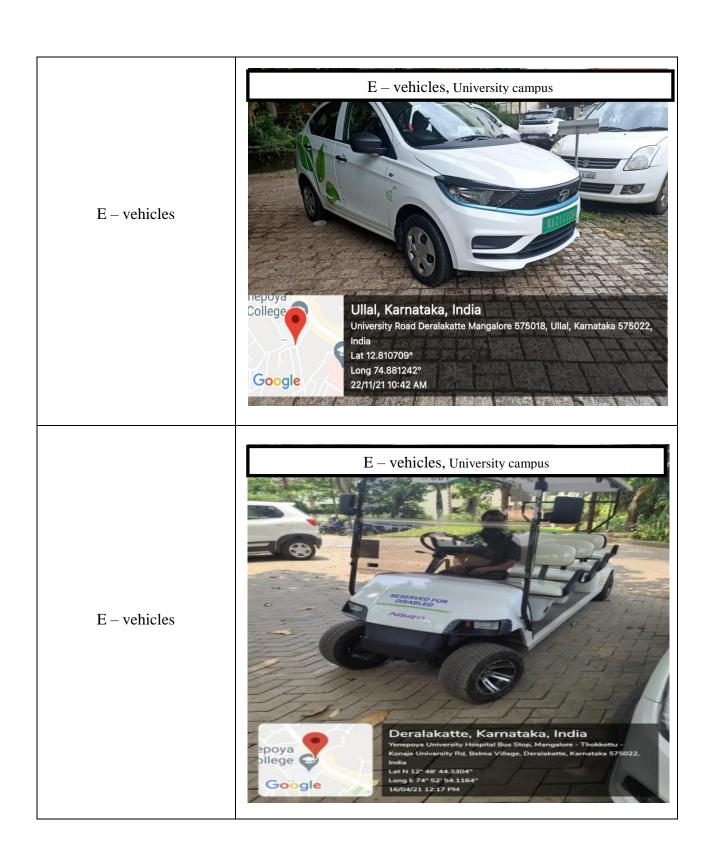




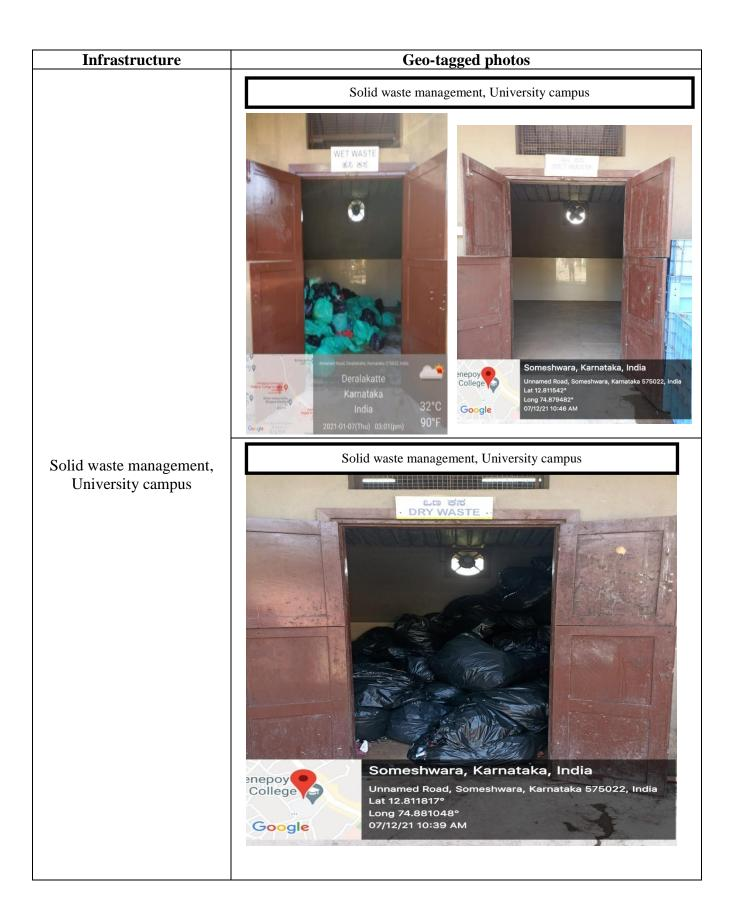


















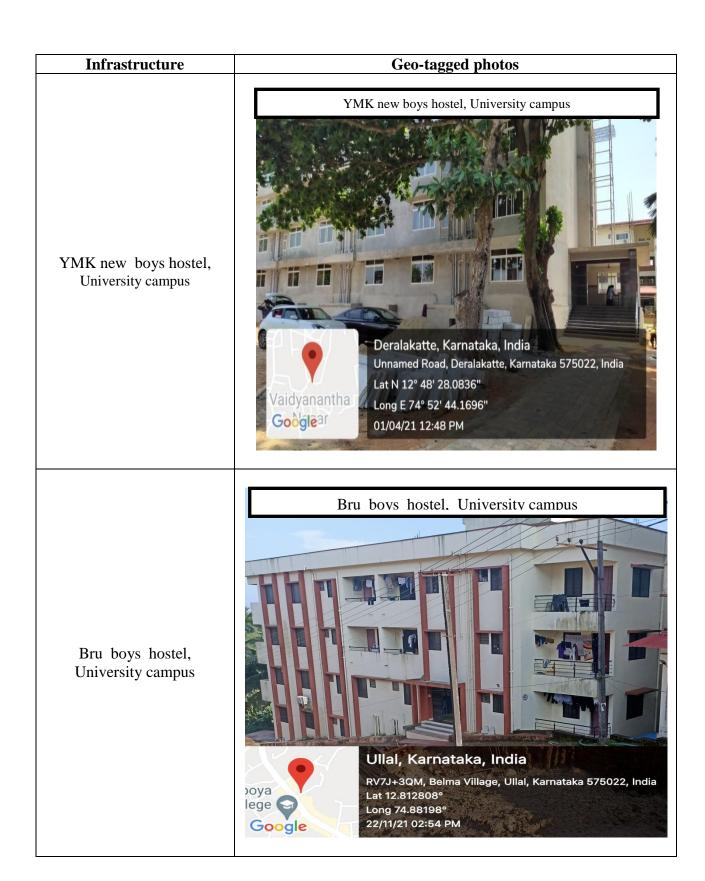
Geo-tagged photos Infrastructure 5. Fire safety measures Fire exit, YAMCH, Balmatta FIRE EXIT Fire exit, YAMCH, Balmatta Karnataka, India Unnamed Road, Karnataka 574199, India Lat N 12° 46' 39.48924" Long E 74° 54' 14.76432" Google 09/03/21 09:59 AM Fire extinguisher and water hydrant, YIASCM, Balmatta Fire extinguisher and water hydrant, YIASCM, Balmatta Someshwara, Karnataka, India Yenepo cal College RV7J+23M, Someshwara, Karnataka 575022, India Lat 12.812224° Long 74.880431° Google 16/11/21 11:31 AM

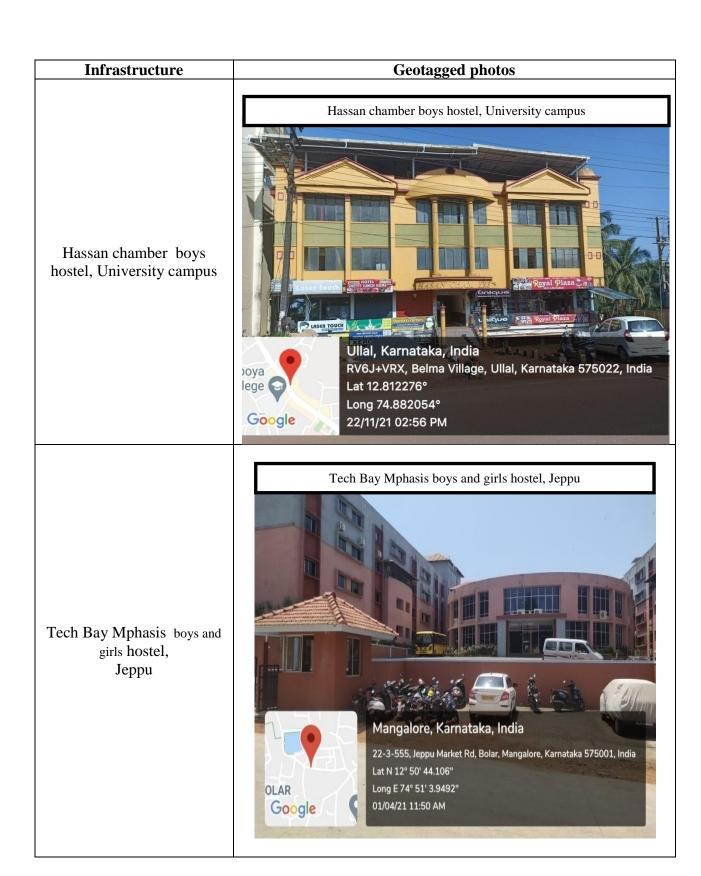


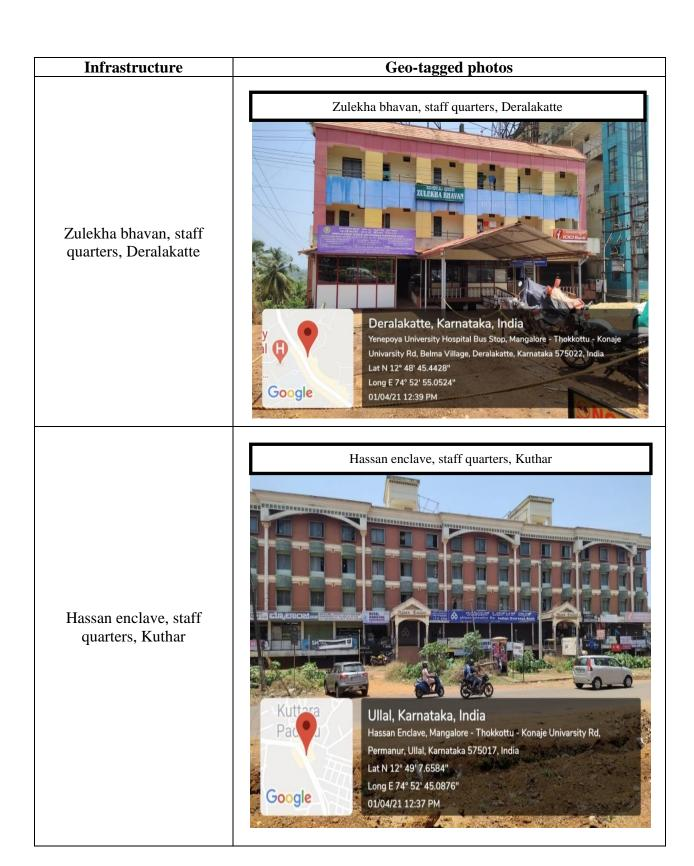








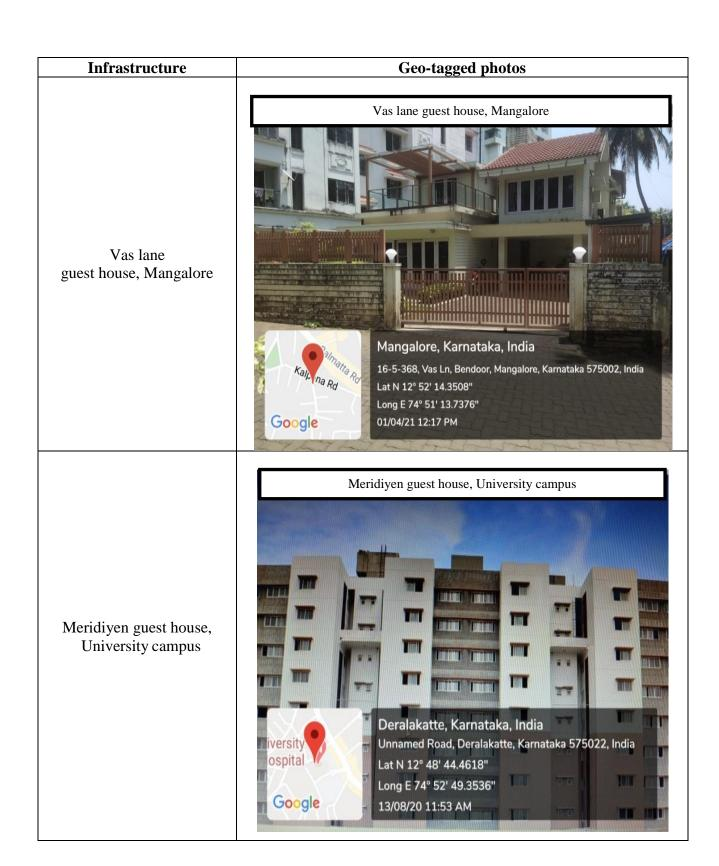


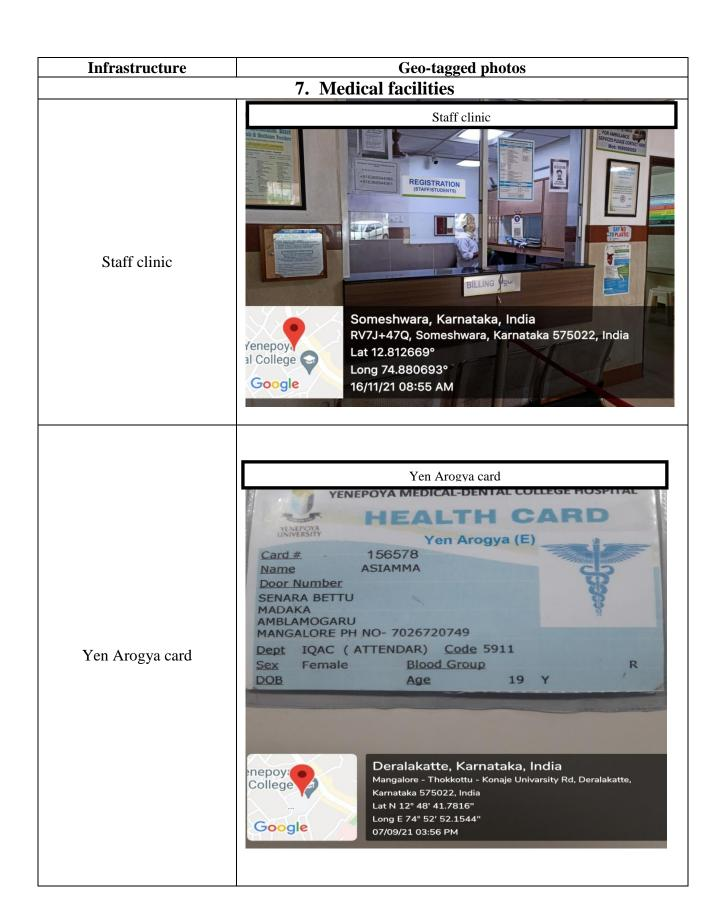



Geo-tagged photos Infrastructure Campus staff quarters, University campus Campus staff quarters, University campus Deralakatte, Karnataka, India Unnamed Road, Deralakatte, Karnataka 575022, India iversity ospital Lat N 12° 48' 44.44128" Long E 74° 52' 49.35432" Google 13/08/20 11:53 AM Silver Sand, staff quarters, Ullal Silver Sand, staff quarters,

Ullal





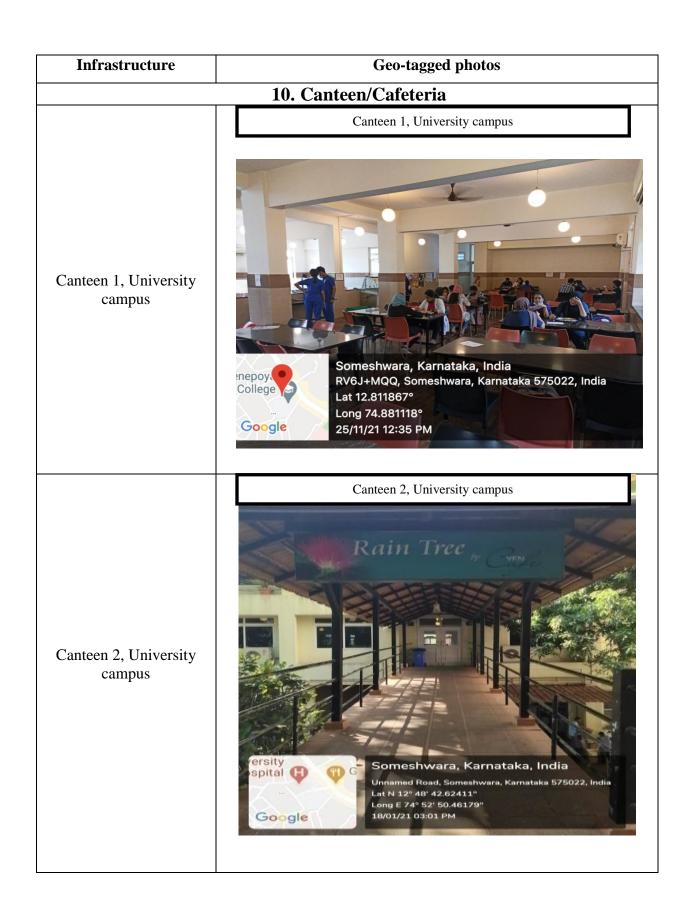


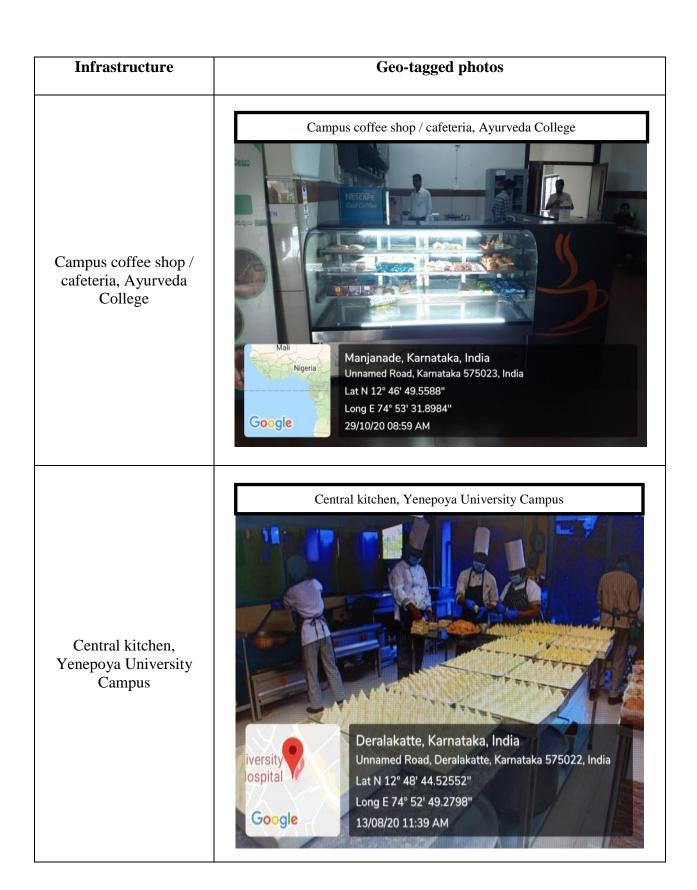


Ladies toilet, University campus (Representative image)

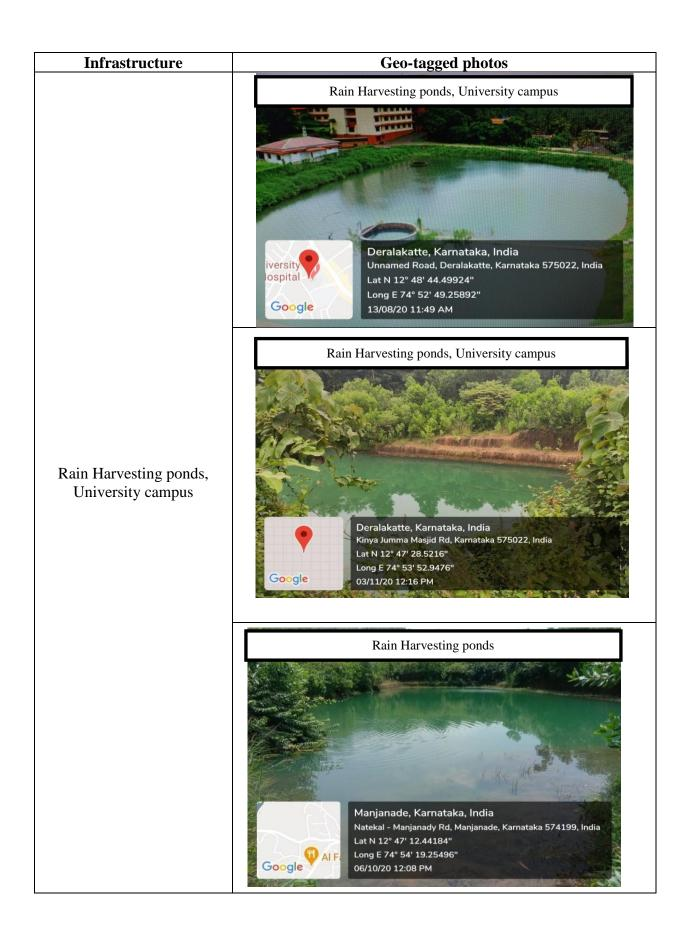


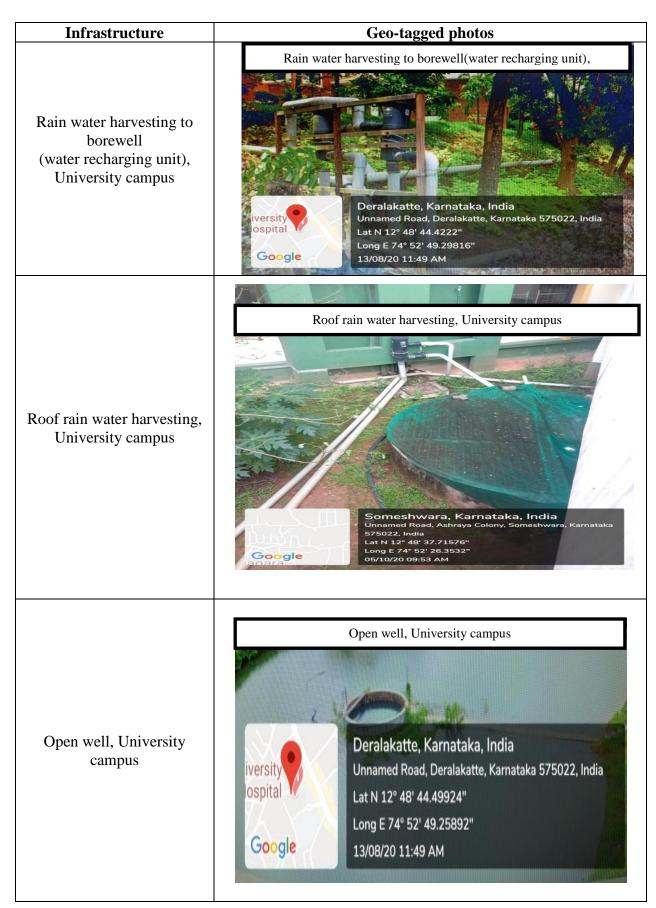






Geo-tagged photos Infrastructure 11. Solar energy tapping and water re – cycling Roof top solar panel, University campus Roof top solar panel, University campus mple 🚭 Ullal, Karnataka, India 575017, India Lat N 12° 49' 5.9376" Long E 74° 52' 35.38452" Google 05/10/20 11:30 AM Solar Panel for electricity, University campus Solar Panel for electricity, University campus Ullal, Karnataka, India Unnamed Road, Someshwara, Karnataka 575022, India Lat N 12° 48' 27.59184" Long E 74° 52' 55.84008" Google 05/10/20 10:50 AM Solar panel for hot water - Hostels, University campus Solar panel for hot water -Hostels, University campus Deralakatte, Karnataka, India Door no-2-310/14,near yenepoya medical college,bagambil nagar, Deralakatte, Karnataka 575018, India Lat N 12° 48' 32.76936" Long E 74° 52' 43.84128" Google 05/10/20 10:48 AM





Infrastructure **Geo-tagged photos** 12. Additional facilities Bank, University campus Bank, University campus Deralakatte, Karnataka, India Unnamed Road, Deralakatte, Karnataka 575022, India ospital Lat N 12° 48' 44.2746" Long E 74° 52' 49.27152" Google 13/08/20 11:36 AM ATM, University campus ATM, University campus Deralakatte, Karnataka, India Unnamed Road, Deralakatte, Karnataka 575022, India Lat N 12° 48' 44.45676" Long E 74° 52' 49.4652" Google 13/08/20 11:35 AM



